

# INELCONE

## ONLINE PUBLIC MEETING

## Bangerter | 4700 South State Environmental Study (SES)

The meeting will begin shortly after 6 p.m. to allow participants time to join the Zoom webinar. Please visit the study website at **udot.utah.gov/bangerter4700south** to access supporting materials for today's presentation.

To submit questions, click the Q&A button on your screen. Our study team will be monitoring the questions and will answer as many as possible following the presentation.

Please note, this event is being recorded and will be available for viewing at udot.utah.gov/bangerter4700south

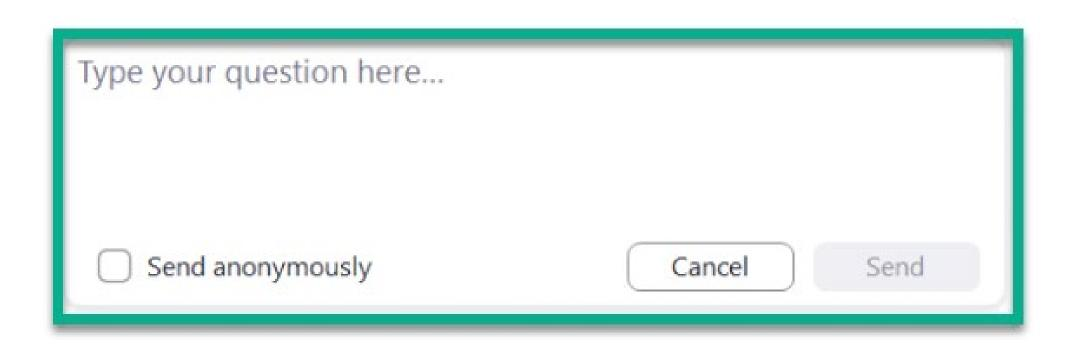


## 1. TO SUBMIT A QUESTION

Click on the Q&A button at the bottom of the screen

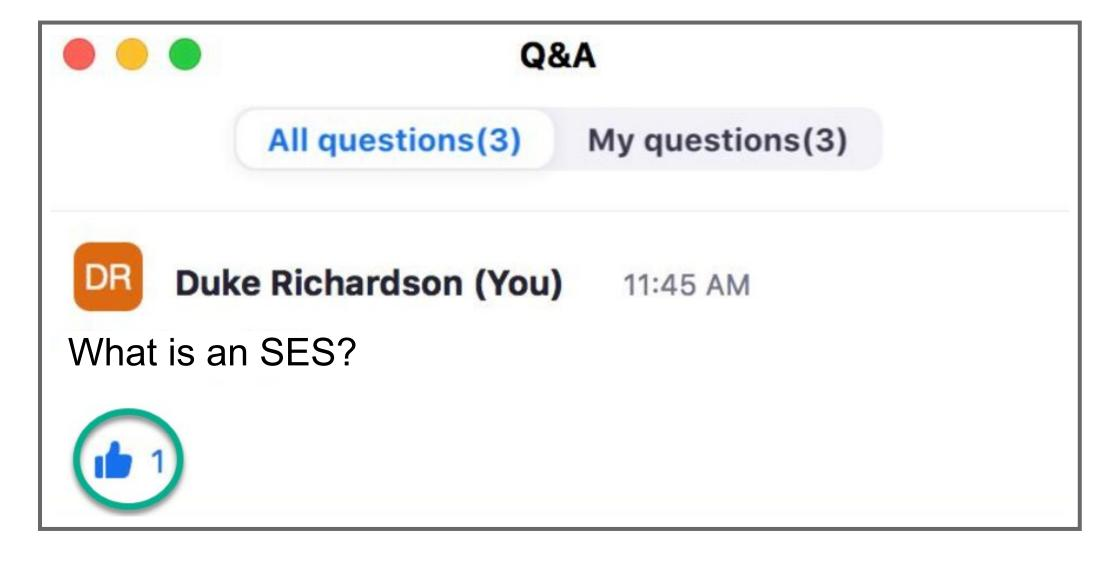


Type question in the Q&A Window



## 2. TO LIKE OR UPVOTE A QUESTION

Click on the "thumbs-up" button underneath questions




This helps us to know how many people have the same question



## STUDY GOALS





Convert all remaining at-grade intersections on Bangerter Highway to grade-separated interchanges, or other freeway-like solutions.



Enhance safety.



Improve travel times and increase mobility.

## STUDY UPDATE





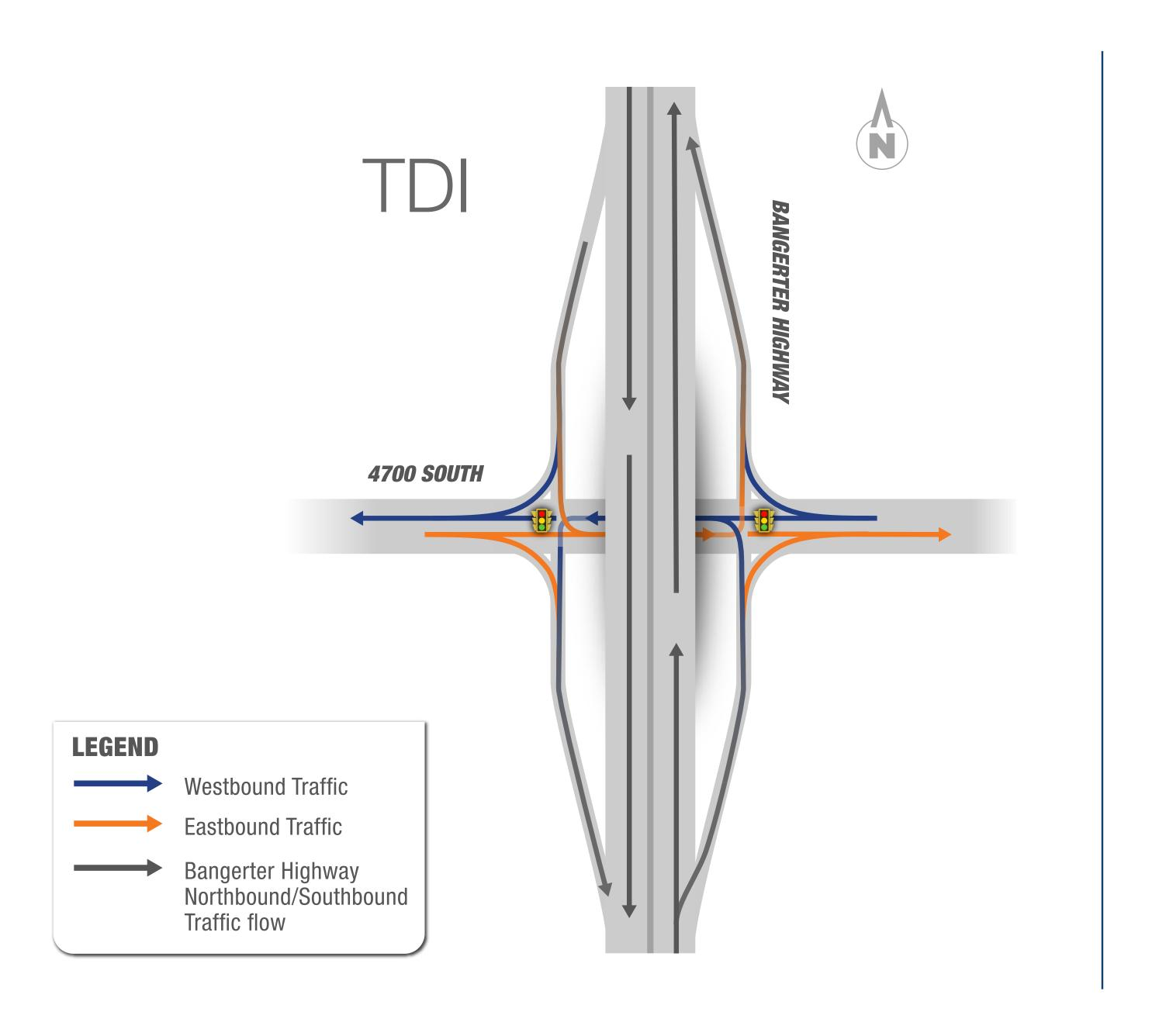
This schedule is process-driven and subject to change.

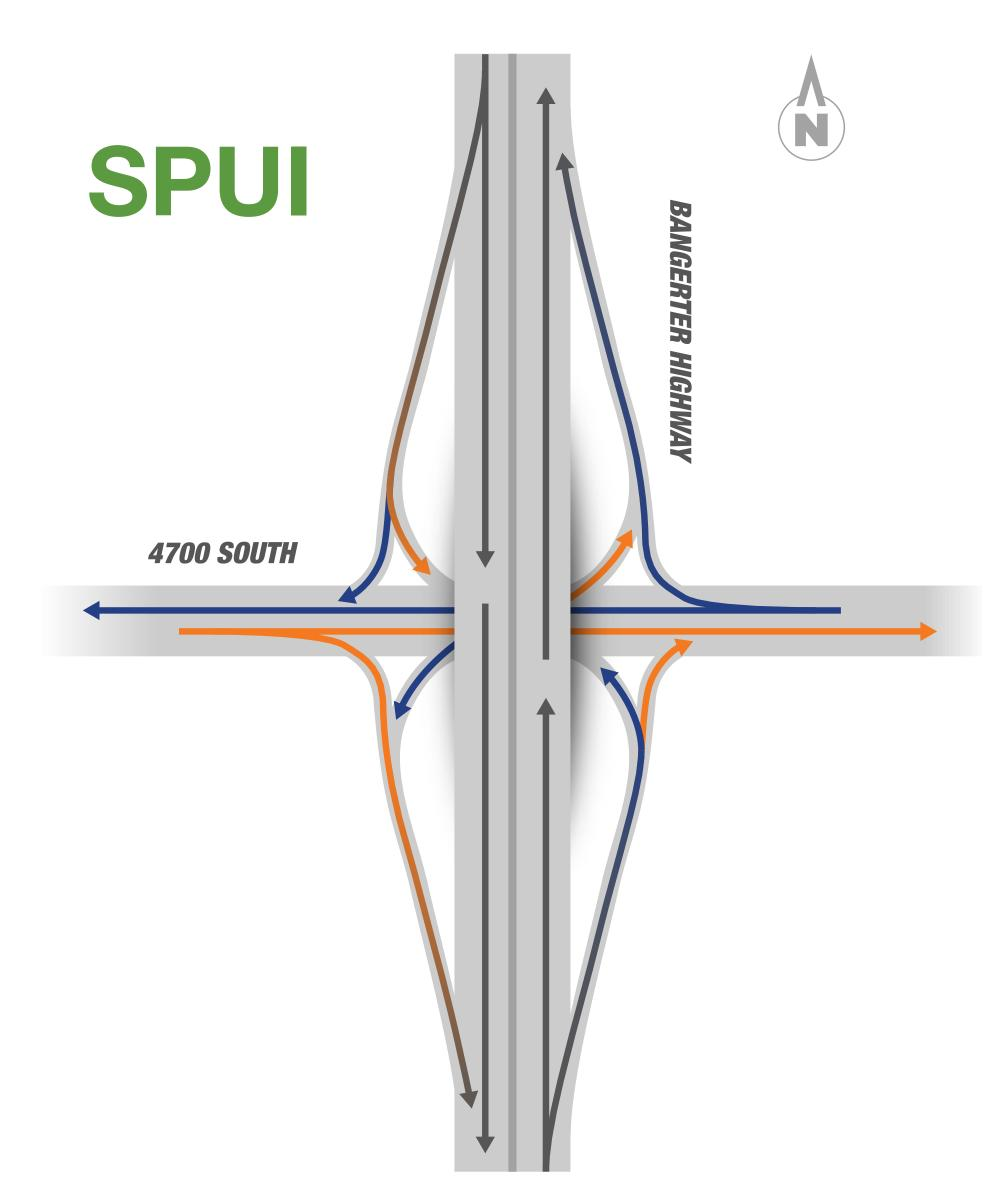
## ALTERNATIVE SELECTION



## INTERCHANGE TYPES

- Tight Diamond Interchange (TDI)
- Single Point Urban Interchange (SPUI)





## ALTERNATIVE SELECTION



## HORIZONTAL ALIGNMENTS


- West Shift
- Hybrid
- East Shift



## VERTICAL ALIGNMENTS



## Bangerter Over



~\$152 Million

## Bangerter Under



~\$169.5 Million

## BANGERTER OVER





Example: 7800 South in West Jordan

- Lowest cost
- No city contribution

- Fewer utility impacts
- 91 impacted properties

## BANGERTER UNDER



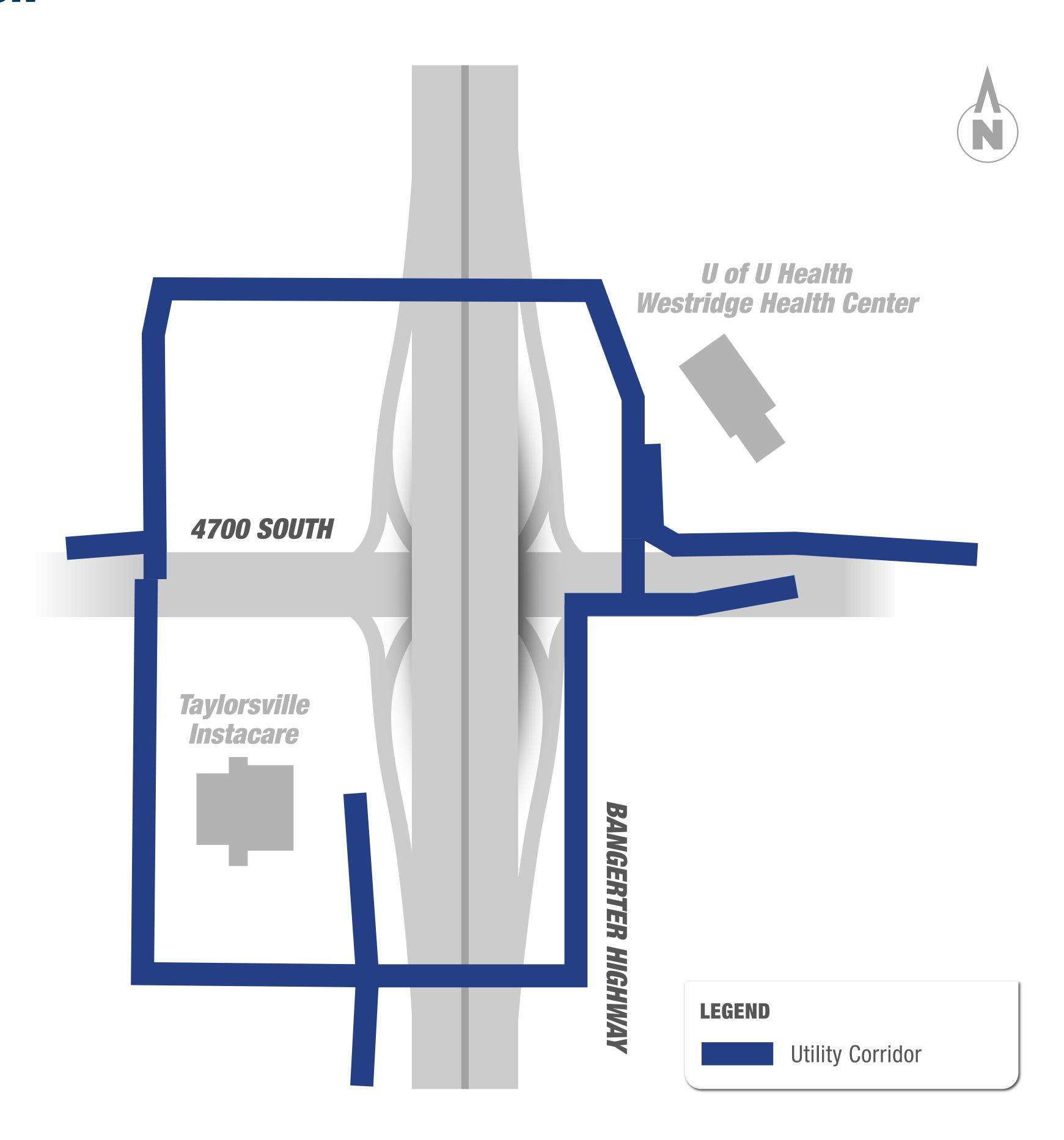


Example: 11400 South in South Jordan

- Highest cost
- Additional cost to go under: \$17.5 million (split 50/50 by UDOT and West Valley City/ Taylorsville)
- Significant utility impacts and relocations
- 91 impacted properties

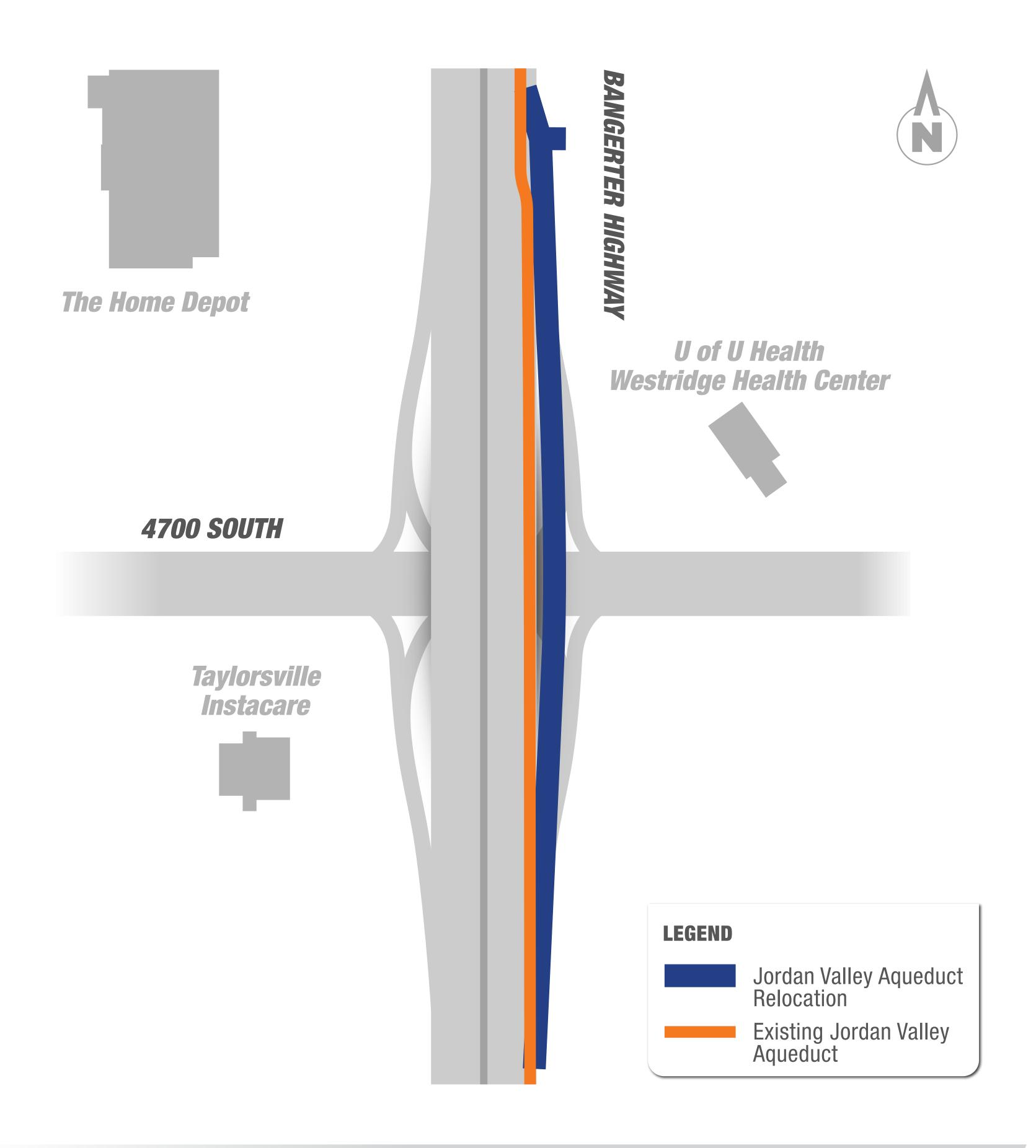
# BANGERTER UNDER UTILITY RELOCATION





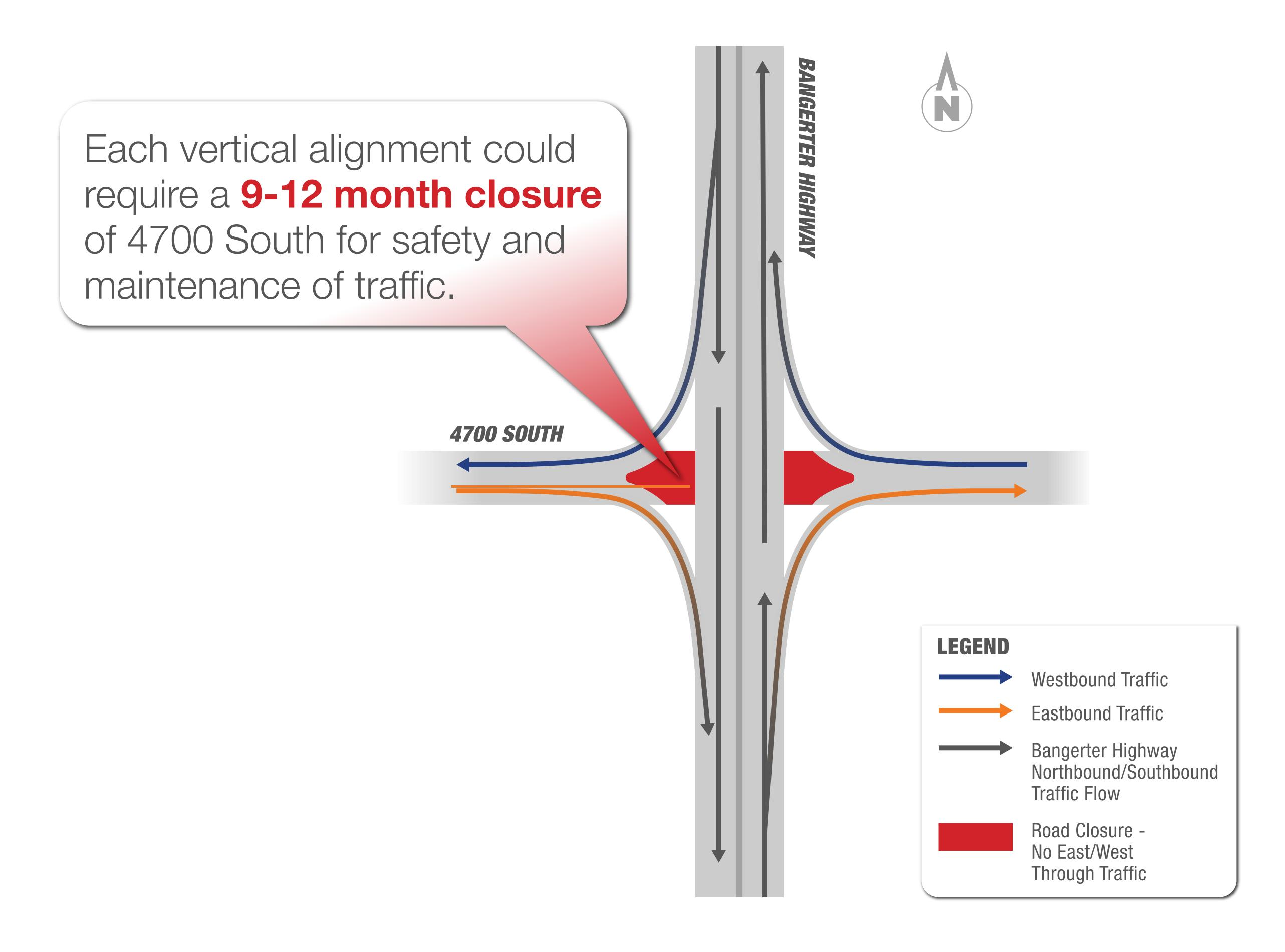
## JORDAN VALLEY AQUEDUCT RELOCATION





## CROSS-STREET CLOSURE





# AFFECTED ENVIRONMENT AND MITIGATION COMMITMENTS



### **Proposed Action Impacts**

### Mitigation

#### Right of Way

- ROW acquisition from 91 parcels
- Approximately 17.27 acres of total property acquisition
- Temporary construction easements and perpetual easements required

Property owners will be compensated according to the requirements of the Utah Relocation Assistance Act.

#### Cultural

The Finding of Effect is Adverse Effect:

- Adverse Effect for 7 eligible architectural properties\*
- No Adverse Effect for 1 archaeological site and 10 architectural properties
- Finding of No Historic Properties Affected for all remaining architectural properties and archaeological sites

UDOT will document the following 7 buildings according to the Utah State Intensive Level Survey Standards (ILS) as required by SHPO:

- 3739 West 4700 South
- 4534 South Orleans Way
- 4526 South Orleans Way
- 4502 South Orleans Way
- 4486 South Orleans Way
- 4472 South Orleans Way 4412 South Orleans Way

\*These properties are eligible for the National Register of Historic Places (NRHP).

#### **Wetlands and Water Resources**

- Less than 2,000 square feet of impacts (including the canal bank and surface water) to the South Jordan Canal.
- Complete work on the canal outside of the irrigation season.
- Comply with the conditions outlined in Nationwide Permit 14 Linear Transportation Projects for impacts to the Utah and Salt Lake Canal and the South Jordan Canal.

# AFFECTED ENVIRONMENT AND MITIGATION COMMITMENTS



### **Proposed Action Impacts**

### Mitigation

#### Noise

#### **Over Option**

- 421 receptors impacted by project noise levels
- 365 receptors exhibit noise levels greater than 10 dBA above existing noise levels
- Walls 1-3 and 5-6 are recommended for balloting. Wall 4 was not feasible and reasonable and is not recommended for balloting. Wall 7 will remain in place.

#### **Under Option**

- 322 receptors impacted by project noise levels
- 287 receptors exhibit noise levels greater than 10 dBA above existing noise levels
- Walls 1-3 and 5-6 are recommended for balloting. Wall 4 was not feasible and reasonable and is not recommended for balloting. Wall 7 will remain in place.

#### **Over Option Evaluated Walls**

- Wall 1: 14 feet tall located on the west side of Bangerter Highway south of 4700 South recommended for balloting
- Wall 2: 14 feet tall located on the west side of Bangerter Highway south of 4700 South recommended for balloting
- Wall 3: 13 feet tall located on the east side of Bangerter Highway south of 4700 South recommended for balloting
- Wall 4: Not recommended for balloting
- Wall 5: 20 feet tall located on the east side of Bangerter Highway north of 4700 South recommended for balloting
- Wall 6: 13 feet tall located on the west side of Bangerter Highway north of 4700 South recommended for balloting
- Wall 7: 13 feet tall located on the west side of Bangerter Highway north of 4700 South to remain in place

#### **Under Option Evaluated Walls**

- Wall 1: 13 feet tall located on the west side of Bangerter Highway south of 4700 South recommended for balloting
- Wall 2: 17 feet tall located on the west side of Bangerter Highway south of 4700 South recommended for balloting
- Wall 3: 13 feet tall located on the east side of Bangerter Highway south of 4700 South recommended for balloting
- Wall 4: Not recommended for balloting
- Wall 5: 17 feet tall located on the east side of Bangerter Highway north of 4700 South recommended for balloting
- Wall 6: 13 feet tall located on the west side of Bangerter Highway north of 4700 South recommended for balloting
- Wall 7: 13 feet tall located on the west side of Bangerter Highway north of 4700 South to remain in place

# AFFECTED ENVIRONMENT AND MITIGATION COMMITMENTS



### **Proposed Action Impacts**

### Mitigation

#### **Hazardous Waste**

#### **Over Option**

No impacts to hazardous waste sites.

#### **Under Option**

 A contaminated ground water plume is located beneath the Bangerter Highway and 4700 South intersection. Based on available information, the depth to ground water is 24.5 feet at the Life Church USGS Monitoring Well.

- Complete Phase I Environmental Site Assessment and/or Phase II Investigation per UDOT procedures.
- Any contamination encountered during project activities will be handled in accordance with the UDOT 2022 Standard Specification 01355.

#### Relocations

- 27 residential relocations
- 3 commercial relocations

Property owners will be compensated according to the requirements of the Utah Relocation Assistance Act.

#### Social

 Both the Bangerter Highway Over Option and Bangerter Highway Under Option would remove the Bible Baptist Church. Displacing the church could negatively affect the congregation. Property owners will be compensated according to the requirements of the Utah Relocation Assistance Act.

#### Construction

#### Over Option

 Delays and temporary east/west closures of 4700 South are possible during construction of the project.

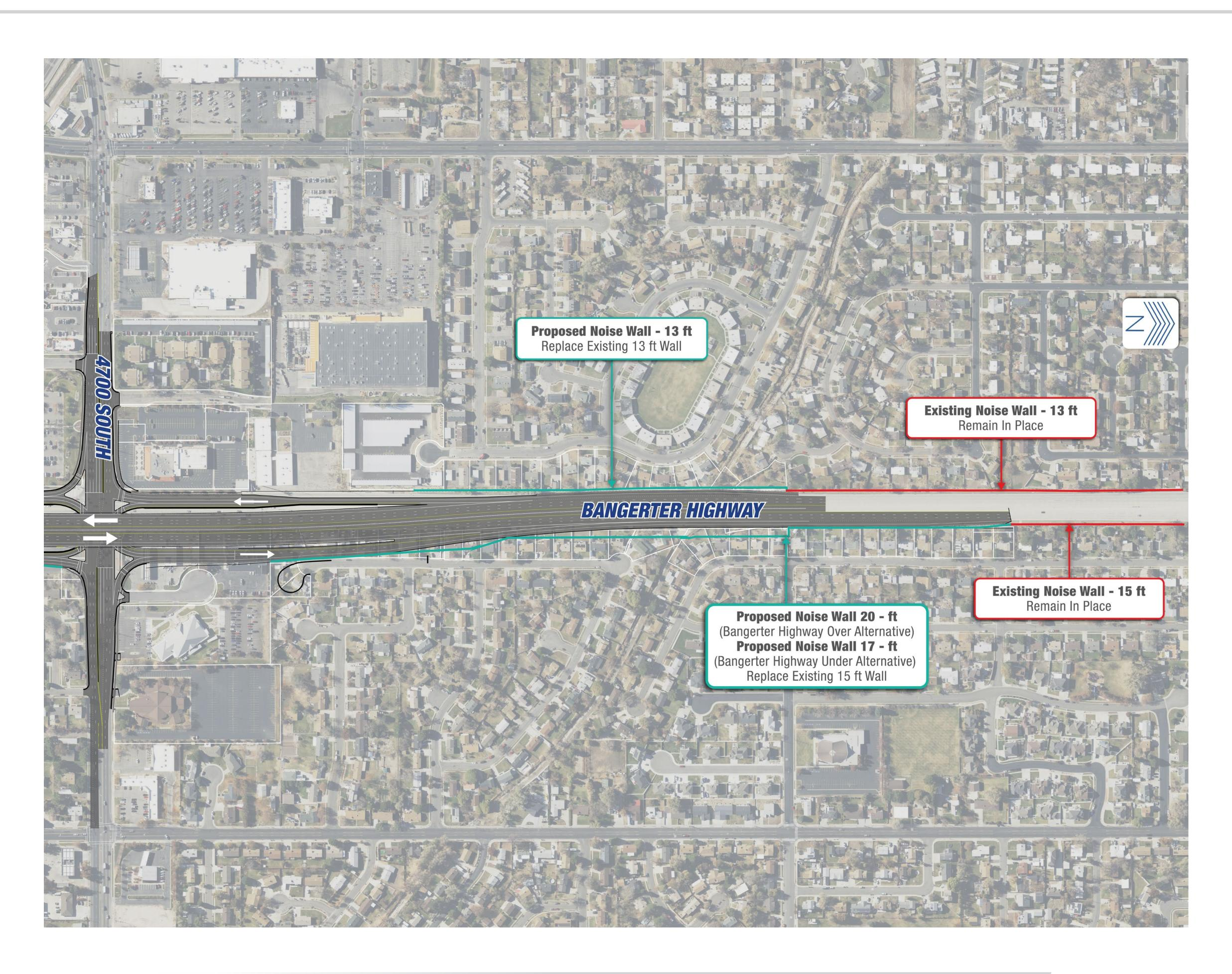
#### **Under Option**

• East and west closures of 4700 South are anticipated for up to 12 months.

Comply with UDOT 2022 Standard Specifications.

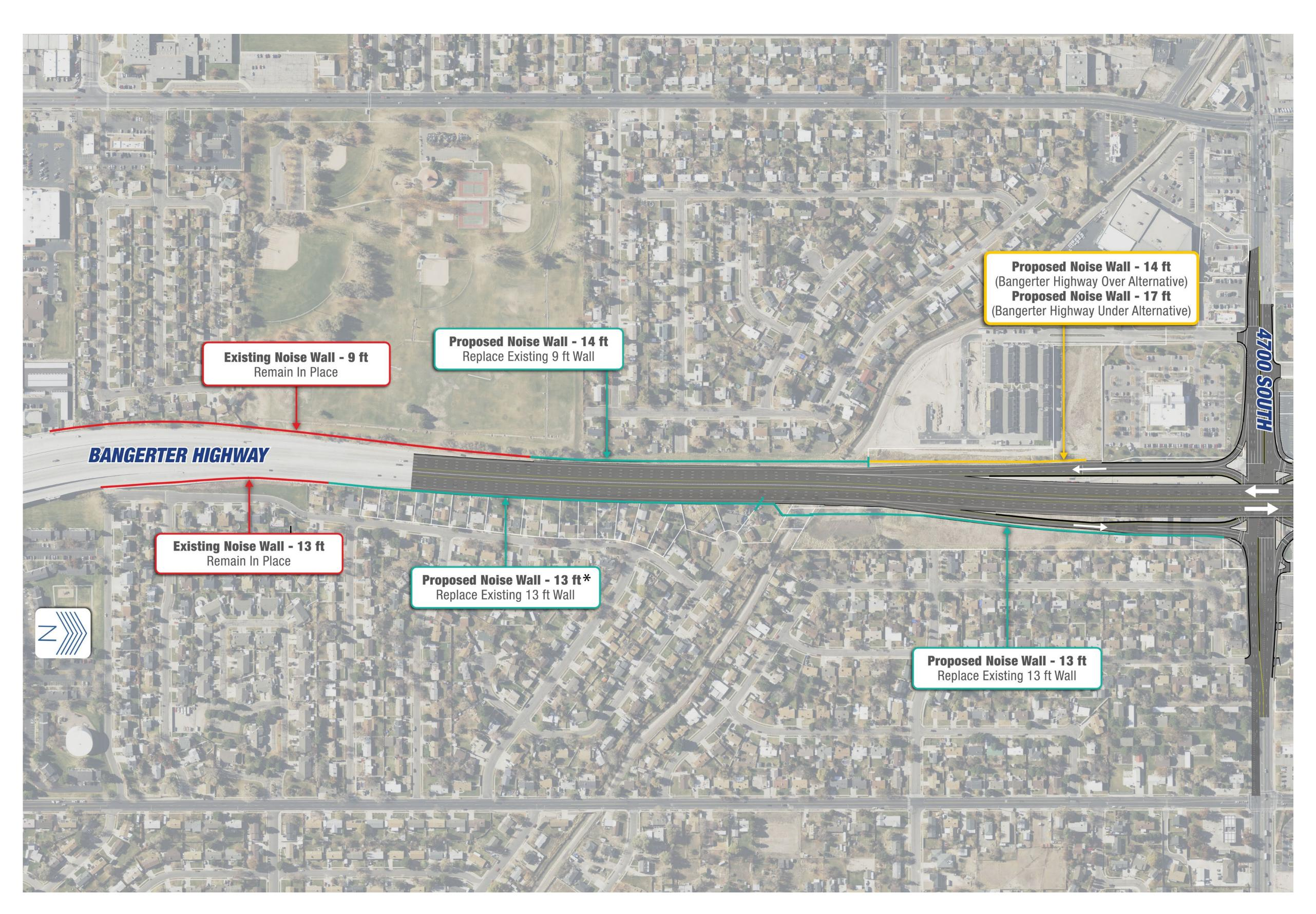
## NOISE WALLS





## NOISE WALLS

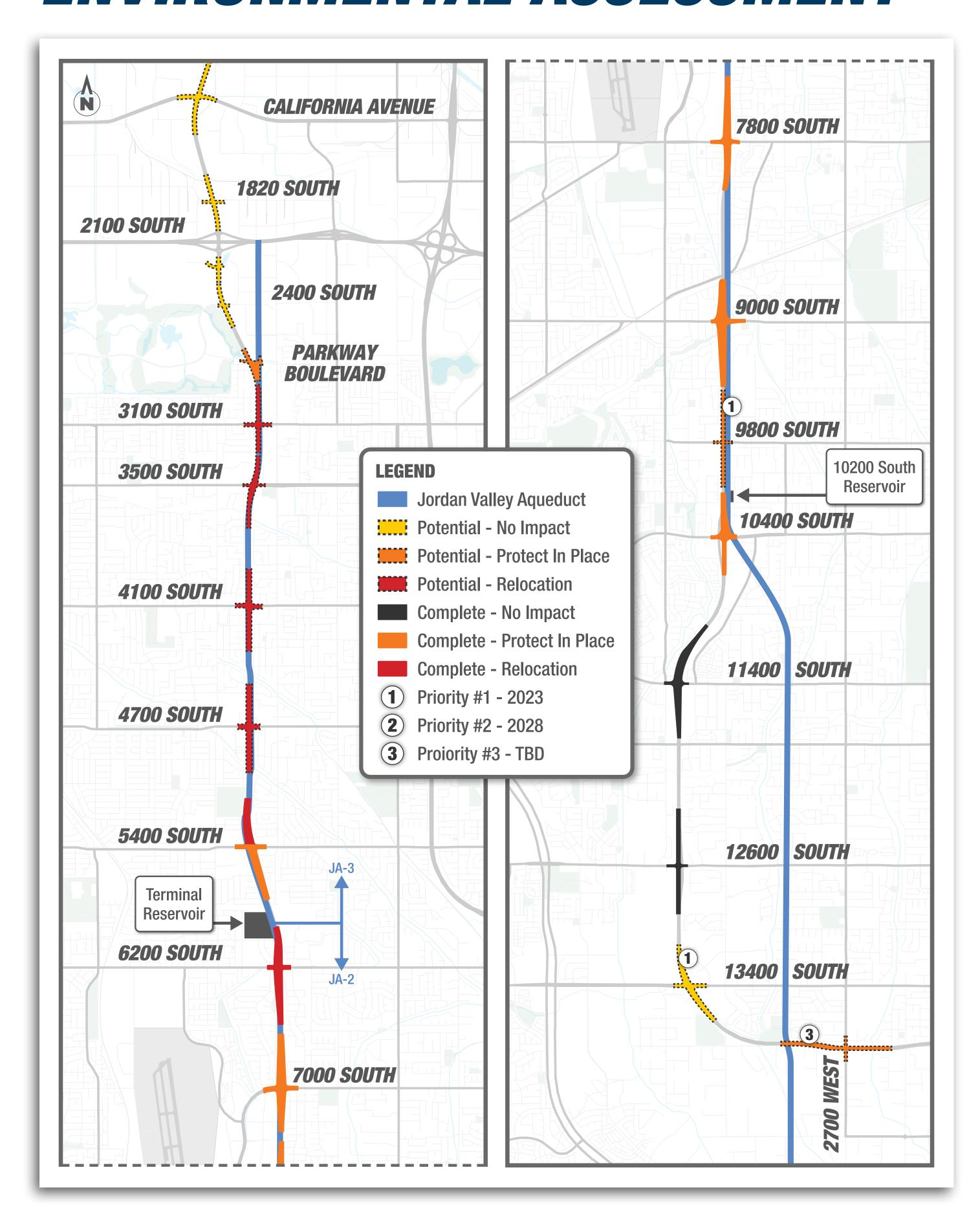




<sup>\*</sup>These improvements will not be included in 2024 construction, but are identified as needed in 2050.

## BUREAU OF RECLAMATION PROGRAMMATIC ENVIRONMENTAL ASSESSMENT





## Jordan Valley Aqueduct

- Review the PEA on the Reclamation website
- Send comments to Jared Baxter, NEPA Specialist at jbaxter@usbr.gov
- Comment period:
   Jan. 30 Feb. 28, 2022

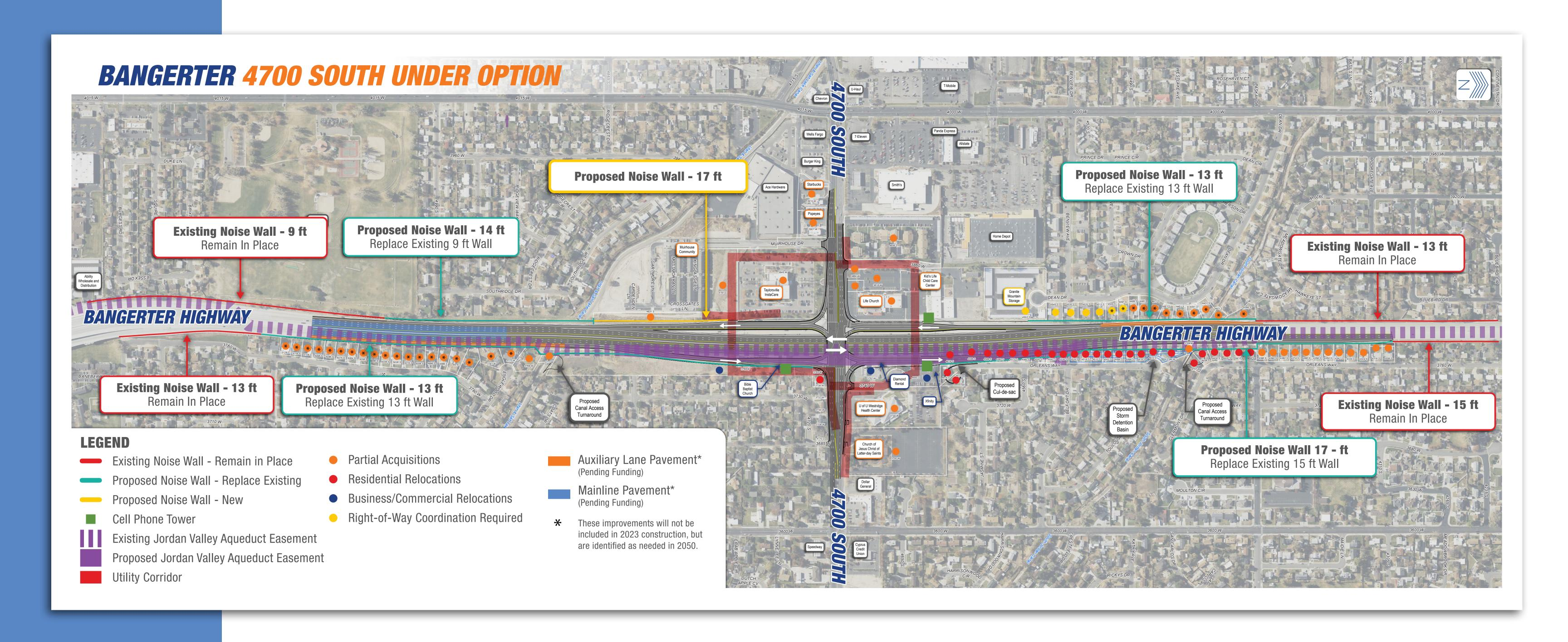
# RIGHT-OF-WAY ACQUISITION PROCESS



- **1. Identification** The study team identifies what properties will be needed to construct the selected alternative.
- 2. Contact Property owners will be contacted directly if their property is identified as a full or partial acquisition.
- 3. Valuation Right-of-way (ROW) professionals will estimate the value of property.
- **4. Acquisition** ROW professionals will work closely with the property owner to acquire needed property at fair market value.

## IMPACTED PROPERTY MAPS





Visit udot.utah.gov/bangerter4700south to review the full design and associated impacts.

## HOW TO COMMENT



- 1. Visit the website: udot.utah.gov/bangerter4700south
- 2. Email study team at bangerter@utah.gov
- 3. Mail a comment to: Bangerter Environmental c/o Avenue 6605 South Redwood Road, Taylorsville, UT 84123

The formal comment period will be open between Jan. 17, 2022 and Feb. 15, 2022.

## NEXT STEPS





This schedule is process-driven and subject to change.

## CONTACT US





Hotline: 888-766-ROAD (7623)



Email: bangerter@utah.gov



Website: udot.utah.gov/bangerter4700south

## Q&A





Brian Allen, P.E. | UDOT Project Manager (PM)



Tyler Allen | UDOT Environmental Manager



Marwan Farah, P.E. | UDOT Bangerter Program Project Manager



Craig Bown | 4700 South Environmental Lead



Eric Lyon, MAI, SR/WA | UDOT Right-of-Way Lead



Nate Dye 4700 South Roadway Design



Laura Ingersoll 4700 S Public Involvement



Duke Richardson 4700 S Public Involvement